


CSU Council on Ocean Affairs, Science & Technology (COAST)

- Ocean and coastal research, education and workforce development for CA
- Over 600 members across 23 CSU campuses
- Access to best available scientific information for evidence-based decision-making and policy development












Platform decommissioning is OIL PLATFORMS OFF S.B. AND VENTURA COUNTIES already happening Date of Installation; Water Depth Oil and gas plant **Irene** 1985; 242 ft. Oil platform Platform to be decommissioned in federal waters Hidalgo Platform to be decommissioned in state waters 1986; 430 ft. ----- Oil and gas pipeline ExxonMobil Las Flores Canyon Plant FM 0&G LLC Gaviota Plant Gaviota El Capitán Harvest ← 1985:675 ft. Harmony •llwood Plant Point Conception Hermosa 1989; 1,198 ft. Santa Barbara 1985; 603 ft. Goleta Carpinteria Carpinteria Plant Henry .-1979; 173 ft. Hondo Holly 1976; 842 ft. 1966; 211 ft. Heritage 1989: 1.075 ft. 1977 1968 190 ft. 1968 188 ft. Hogan 1967; 154ft. Platform, Holly Ventura Hillhouse • Houchin 1968; 163 ft. • Gilda 1981; 205 ft. 1969: 190 ft. Habitat DCORLLC Mandalay **Grace** 1979; 318 ft. **Gail** 1987;739 ft. Port Hueneme 1980; 95 ft. Getty Images

Opening Remarks

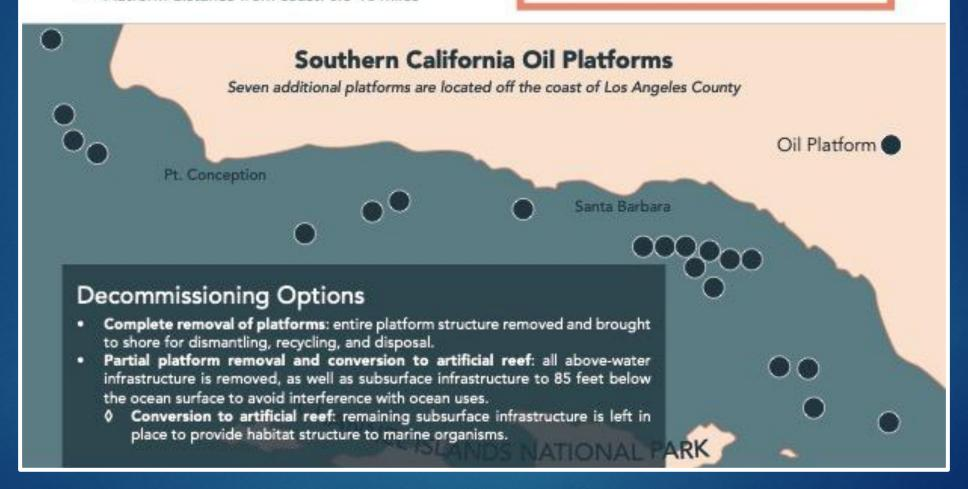


Assemblymember Gregg Hart, District 37

Quick Facts

- 34 oil & gas platforms installed offshore of California between 1968-1989
- 27 remaining: 4 in state waters; 23 in federal waters
- Water depth range of platforms: 30-1,198 ft
- Platform distance from coast: 0.5-10 miles

As many of these oil rigs begin to reach the end of their useful life, decision-makers will face the challenge of how to decommission rigs to minimize risks and maximize benefits.



<u>Panel</u>

Jennifer Lucchesi, Executive Officer California State Lands Commission Dr. Jeremy Claisse, Associate Professor Cal Poly Pomona Espe Vielma, Environmental Justice Coalition for Water





