

Retrofitting Sacramento State Campus with Low Impact Development Stormwater Control Measures: A Local Project with Regional Intent

Kevin Murphy, P.E. Joel Shinneman, EIT OWP at Sacramento State



Project Highlights

- Setting
- Incentives and Opportunities
- ► LID Palette
- Retrofit Stories
- Performance
- Outreach



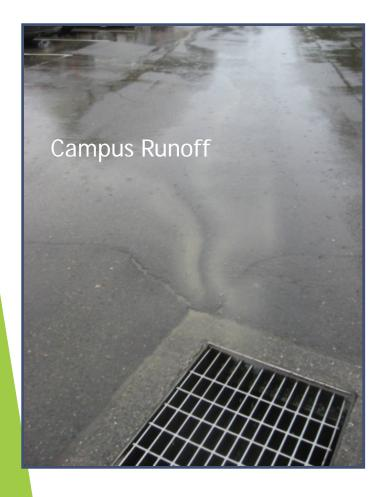
Setting

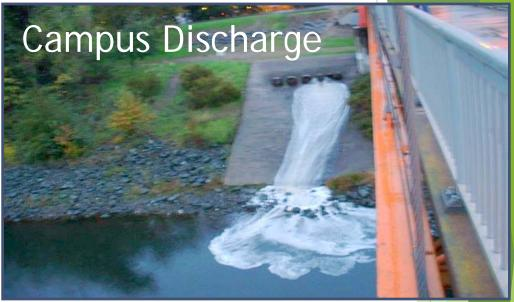


Setting



Setting







Incentives and Opportunities

- Sac State
 - ▶ Phase II Permit
 - ▶ 20 year Master Plan
 - Living Lab Vision
- State Water Board
 - ► Prop. 84 Stormwater Grant Program: LID
- Sacramento Stormwater Quality Partnership
 - ▶ Phase I Permit
 - New LID Standards

Incentives and Opportunities



State Water Resources Control Board (Proposition 84 Stormwater Grant) City of Sacramento Office of Water Programs @ Sacramento State/UEI Sacramento State Facilities Management





- Dry Creek Conservancy
- American Basin Council of Watersheds
- County of Sacramento





Urban Rain Design







Incentives and Opportunities: Local and Regional Benefits

- Water Quality & Environmental
 - Protect river's beneficial uses
 - ► Comply with stormwater permits
- Water Supply
 - ► Recharge groundwater
 - ► Reduce irrigation
- Community
 - Improve campus aesthetics/connectivity
 - Support campus education and research
 - Create a regional demonstration site
 - Foster watershed-scale alliances

LID Palette: Sites









LID Palette: Sites



LID Palette: Parking Lots

▶ Bioretention Planters









LID Palette: Parking Lots

Bioretention planters



LID Palette: Parking Lots

Curb cuts, Infiltrating bioswale





Curb cuts

LID Palette: Streets

► Green Street



LID Palette: Streets

Curb cuts, rain gardens




LID Palette: Roof Tops

Downspout Disconnect, Flow-Through Planter









LID Palette: Roof Tops

Downspout Disconnect, Rain Gardens, Porous Pavement









LID Palette: Existing Landscape

Raised inlets, Rain gardens, Porous pavement









LID Palette: Plants















- Preserving existing infrastructure
- Improving the landscaping
- Integrating porous pavement into streets
- Building next to a structure
- Compatibility with future site plans
- Underground surprises
- Changing conventional construction practices
- Fitting into existing drainage system
- Minimizing the loss of parking stalls
- Fitting into existing topography
- Imperfections in existing grades
- Infiltration issues
- Making lawns greener
- Saving trees

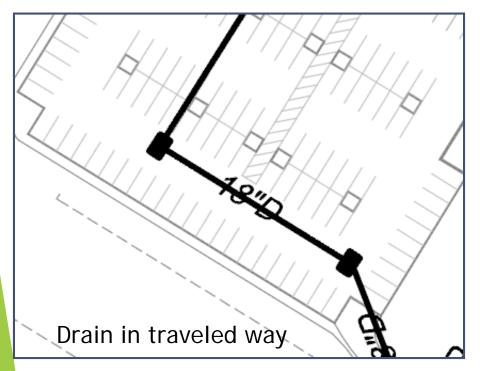
- Compatibility with Future Site Plans
 - Campus 20 year Master Plan

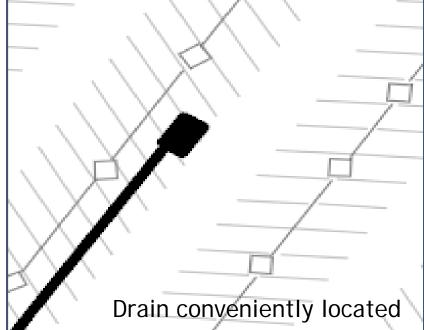


- Changing conventional construction practices
 - Keep heavy equipment off

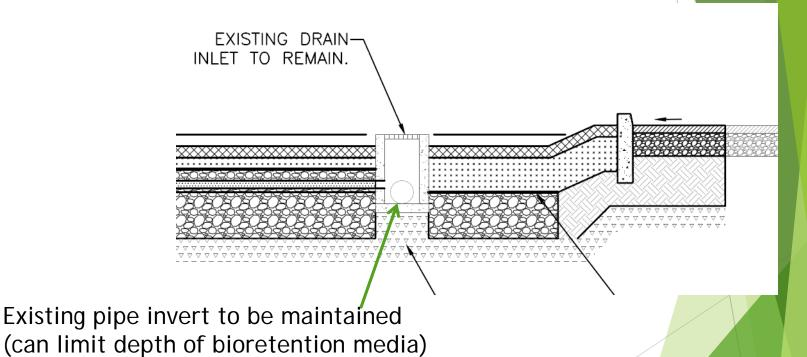


- Fitting into the existing drainage system
 - Horizontal

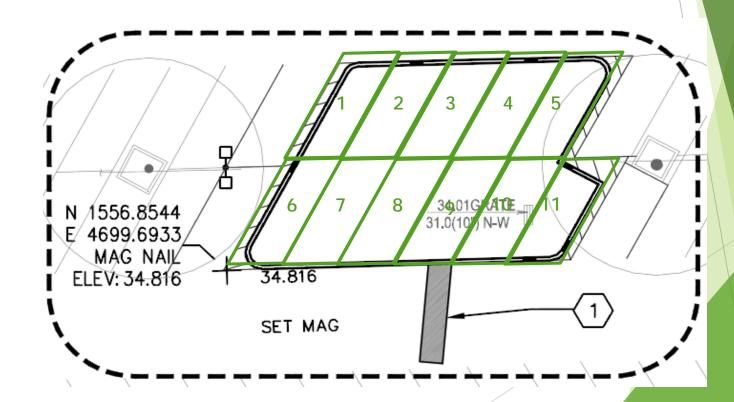




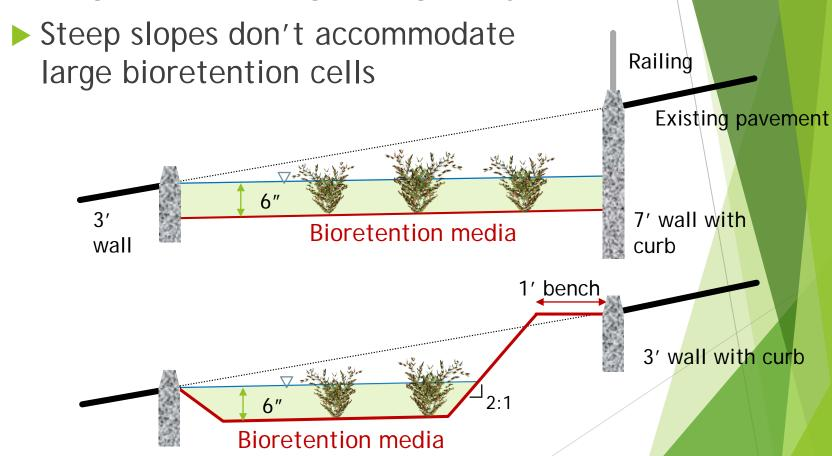
- Fitting into the existing drainage system
 - Vertical



- Minimizing loss of parking stalls
 - A-symmetric geometry



► Fitting into existing topography



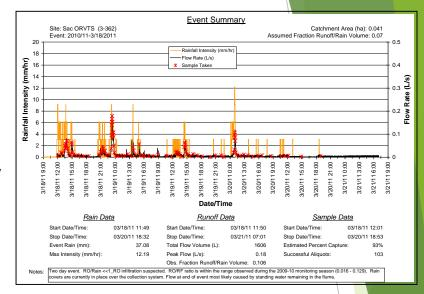
Saving trees





Performance

- Measure Flows
- ► Analyze Water Quality
- Data Evaluation








Education and Outreach











Sustainability to boost water collecting efforts with drain

LID project plans to redirect rain from campus to river

By Allsha Garcin

Viscolopolity

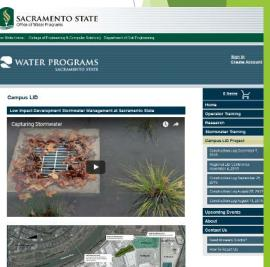
Jan Hermannel Land Annual Service from campus to river

By Allsha Garcin

January 19 (1986) 1997 (1987)

January 1997 (1987) 1997 (

oost water with drain on campus to river sequence of the control o



Special Thanks







Funding for this project has been provided in full or in part through an agreement with the State Water Resources Control Board. The contents of this document do not necessarily reflect the views and policies of the State Water Resources Control Board, nor does mention of trade names or commercial products constitute endorsement or recommendation for use.

https://www.owp.csus.edu/lid/



kevin.murphy@owp.csus.edu joel.shinneman@owp.csus.edu